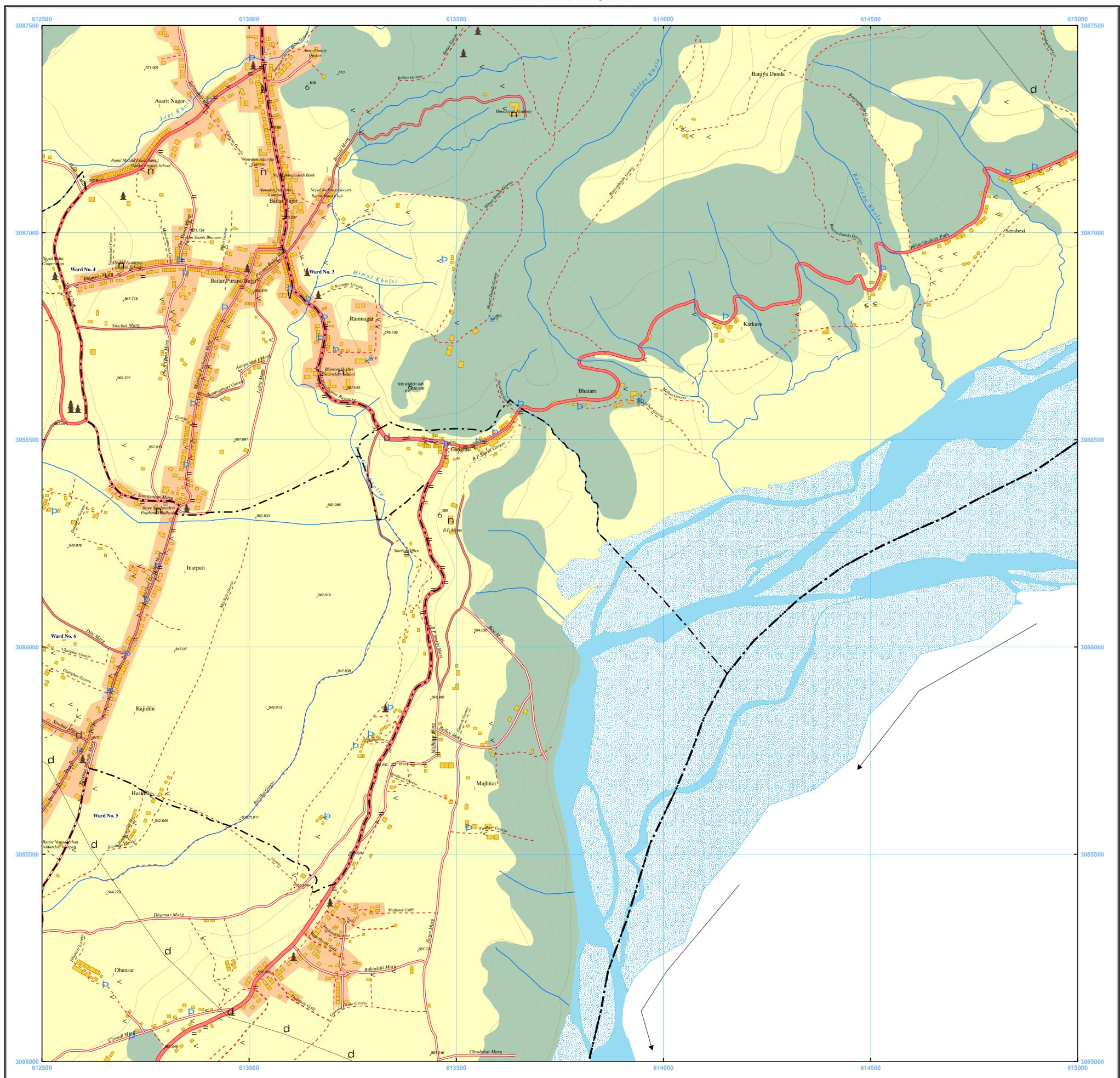

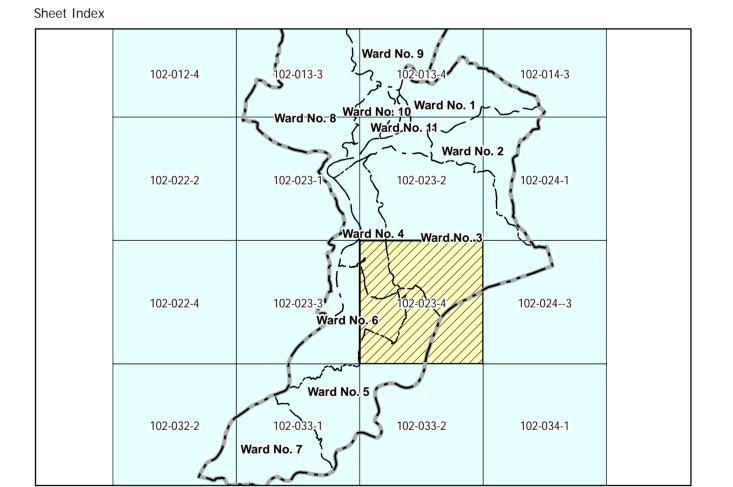
Scale 1:5000 SHEET NO. 102-023-04



TOPOGRAPHIC BASE MAP OF BIDUR MUNICIPALITY Ward Number Place Name Bench mark Cultivation, Forest Plantation, Shrub, Orchard Barrenland, Built-up School/College Temple, Monastery Highway with bridge (Pitched) Highway (Gravelled) Cemetery, Crematory District Road with bridge (Pitched) District Road (Gravelled) District Road (Earthen) Chautara, Tower Other Road with bridge (Pitched) Monument, Govt. Office Other Road (Gravelled) Police station, Post office Other Road (Earthen) Bus park, Petrol pump Other Road Stone Paved Hospital, Health post Main trail with bridge * Õ Public Toilet, Poultry Farm Foot trail with bridge Causeway d d d Hightension line Tunnel d d Transformer, Pylon Ford Local Electric pole Telephone cabinet Telephone exchange Stream, River Telephone pole Canal, Aqueduct Water tank, Well, Spring Sand, Flow Direction





ap History

This base map has been prepared from 1:15,000 scale aerial photographs of 1999 and updated from field verification in November 2007-January 2008.

Ground verification has been carried out for the collection of geographical names, place names, government/private institutions,

government/private buildings etc.

Utility infrastructures such as electricity, telephone, sewerage and water supply were incorporated from information collected from concerned authorities and field data.

The map and associated data are owned by DUDBC/UEIP and Bidur Municipality. Unauthorized publication and use is liable to



Government of Nepal Ministry of Physical Planning and Works Department of Urban Development and Building Construction Urban and Environmental Improvement Project



Prepared by



(Environment & Resource Management Consultant)
New Baneswor, Kathmandu Nepal
P.O. Box:12419, Kathmandu
Tel:977 01 4483064, 445863, Fax 977 01 4483064
Email:safe@ermc.wlink.com.np, http://www.ermcnepal.com